

### Notes:

WOOD FENCE ALONG NORTH LOT LINE ENCROACHES 3.19" ONTO LAKE COMMON AREA.

# MAP OF BOUNDARY SURVEY

**Property Address:** 

1234 NO NAME STREET MIAMI, FL 33135



7925 Coral Way Miami, FL 33155-6524 www.OnlineLandSurveyors.Com SURVEYOR'S CERTIFICATION: I HEREBY CERTIFY THAT THIS BOUNDARY SURVEY IS A TRUE AND CORRECT REPRESENTATION OF A SURVEY PREPARED UNDER MY DIRECTION. THIS COMPLIES WITH THE MINIMUM TECHNICAL STANDARDS, AS SET FORTH BY THE STATE OF FLORIDA BOARD OF PROFESSIONAL LAND SURVEYORS IN CHAPTER 61G17-6, FLORIDA ADMINISTRATIVE CODE RURSUANT TO 472.02, FLORIDA STATUES.

SIGNED

STATE OF FLORIDA

FOR THE FIRM

P.S.M. No. 5259

P.S.M. No. 5259

NOT VALID WITHOUT AN AUTHENTIC ELECTRONIC SIGNATURE AND AUTHENTICATED ELECTRONIC SEAL, AND/OR THE SIGNATURE AND/OR THE ORIGINAL RAISED SEAL OF A LICENSED SURVEYOR AND MAPPER. THE SEAL APPEARING ON THIS DOCUMENT WAS AUTHORIZED BY FERNANDO V. GOMEZ, P.S.M. NO. 5259 ON THE SURVEY DATE NOTED HEREON.



LOCATION MAP N.T.S.

# PROPERTY FRONT VIEW

### **CERTIFIED TO:**

INTEREST MAY APPEAR.

MINNY MOUSE TITLE COMPANY NAME FIDELITY NATIONAL TITLE INSURANCE COMPANY ITS'SUCCESSORS AND/OR ASSIGNS AS THEIR

### **FLOOD INFORMATION:**

**Community Number:** MIAMI-DADE COUNTY 120635

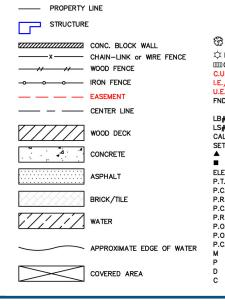
**Panel Number:** 12011C0305

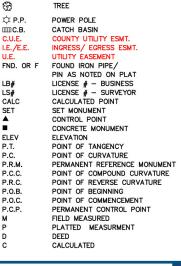
Suffix: L

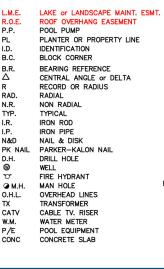
**Date of Firm Index:** 9/11/2009 Flood Zone: AΗ Base Flood Elevation: 10.0 Date of Survey: 10/30/2012

LOT 9, BLOCK 1, OF SUBDIVISION EUGENIA GROVES PARK, ACCORDING TO THE PLAT **LEGAL DESCRIPTION:** THEREOF AS RECORDED IN PLAT BOOK 41, PAGE 56, OF THE PUBLIC RECORDS OF MIAMI-DADE COUNTY, **FLORIDA** 

# Surveyor's Legend







L.B.E. L.A.E. TEL. E.U.B. DWY GAR. N.T.S. T.O.B. E.O.W. E/P OR E.O.P. C.V.G. B.S.L. S.T.L. € R/W C.M.E. A.E.

DRAINAGE EASEMENT LANDSCAPE BUFFER ESMT. TELEPHONE FACILITIES UTILITY POLE ELECTRIC UTILITY BOX SEPTIC TANK DRAIN FIELD AIR CONDITIONER CONC SIDEWALK DRIVEWAY SCREEN GARAGE **ENCLOSURE** NOT TO SCALE FINISHED FLOOR TOP OF BANK EDGE OF WATER
EDGE OF PAVEMENT
CONCRETE VALLEY GUTTER
BUILDING SETBACK LINE SURVEY TIE LINE CENTER LINE RIGHT OF WAY
PUBLIC UTILITY EASEMENT
CANAL MAINTENANCE EASEMENT
ANCHOR EASEMENT

### **GENERAL NOTES:**

- LEGAL DESCRIPTION PROVIDED BY OTHERS.
- 3)
- LEGAL DESCRIPTION PROVIDED BY OTHERS.

  EXAMINATION OF THE ABSTRACT OF TITLE WILL HAVE TO BE MADE TO DETERMINE RECORDED INSTRUMENTS, IF ANY, AFFECTING PROPERTY.

  THE LANDS SHOWN HEREON WERE NOT ABSTRACTED FOR EASEMENT OR OTHER RECORDED ENCUMBERANCES NOT SHOWN ON THE PLAT.

  THE PURPOSE OF THIS SURVEY IS FOR USE IN OBTAINING TITLE INSURANCE AND FINANCING AND SHOULD NOT BE USED FOR CONSTRUCTION, AND FINANCING AND SHOULD NOT BE USED FOR CONSTRUCTION,
  PERMITTING DESIGN, OR ANY OTHER PURPOSE WITHOUT THE WRITTEN
  CONSENT OF ONLINE LAND SURVEYORS INC.
  UNDERGROUND PORTIONS OF FOOTINGS, FOUNDATIONS OR OTHER
  IMPROVEMENTS WERE NOT LOCATED.
- 5)
- ONLY VISIBLE AND ABOVE GROUND ENCROACHMENTS LOCATED. FENCE OWNERSHIP NOT DETERMINED. WALL TIES ARE TO THE FACE OF THE WALL.
- WALL TIES ARE TO THE FACE OF THE WALL.
  BEARINGS REFERENCED TO LINE NOTED AS B.R.
  BOUNDARY SURVEY MEANS A DRAWING AND/OR GRAPHIC REPRESENTATION
  OF THE SURVEY WORK PERFORMED IN THE FIELD, COULD BE DRAWN AT A
  SHOWN SCALE AND/OR NOT TO SCALE.
  NO IDENTIFICATION FOUND ON PROPERTY CORNERS UNLESS NOTED.
  NOT VALID UNLESS SEALED WITH THE SIGNING SURVEYORS EMBOSSED OR

- ELECTONIC SEAL.

  DIMENSIONS SHOWN ARE PLAT AND MEASURED UNLESS OTHERWISE SHOWN.

  ELEVATIONS IF SHOWN ARE BASED UPON N.G.V.D. 1929 UNLESS OTHERWISE
- THIS IS A BOUNDARY SURVEY UNLESS OTHERWISE NOTED.
  THIS IS A BOUNDARY SURVEY HAS BEEN PREPARED FOR THE EXCLUSIVE USE OF
  THE ENTITIES NAMED HEREON, THE CERTIFICATIONS DO NOT EXTEND TO ANY UNNAMED PARTIES

# Florida Land **Title Association** Affiliate Member

## Printing to Scale:

- Select "None" from Page Scaling
- Deselect "Auto-Rotate and Center"
- Select "Choose paper source by PDF page size

FIELD WORK:	10/29/2012
DRAWN BY:	C.S.
CHECKED BY:	F.V.G.
FINAL REVISION:	10/30/2012
COMPLETED:	10/30/2012
SCALE:	1" = 20'
SURVEY CODE:	O-1809



rage Handling
Conies: 1 Collate

3 ✓ Choose paper source by PDF page size

Page Scaling: 1 None

2 Auto-Rotate and Center



7925 Coral Way Miami, FL 33155-6524 Phone: (305) 910-0123 Fax: (305) 675-0999 www.OnlineLandSurveyors.Com